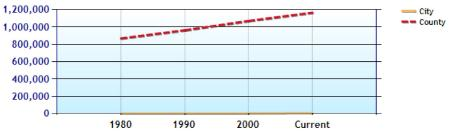
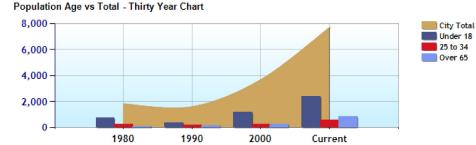
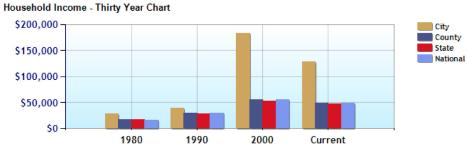
## Demographics near New Albany, OH

	City	County	State	National
Weighborhood Type	Suburban			
Population	7,724	1,163,414	11,536,504	308,035,306
Population Density	668.3	2,186.1	282.3	87.1
Percent Male	49.6%	48.7%	48.8%	49.3%
Percent Female	50.4%	51.3%	51.2%	51.0%
3 Median Age	37.3	33.5	38.7	37.3
People per Household	3.0	2.4	2.4	2.6
Intersection Median Household Income	\$102,777	\$49,961	\$47,745	\$50,935
Average Income per Capita	\$47,562	\$26,702	\$24,889	\$26,154

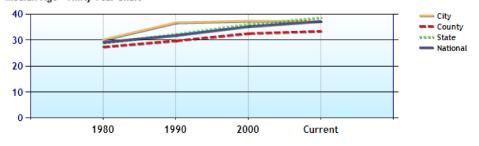


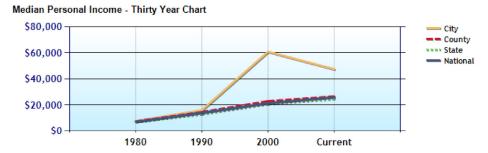


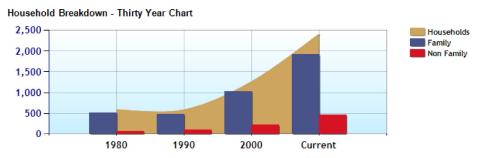




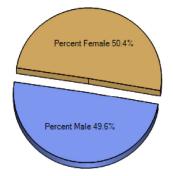








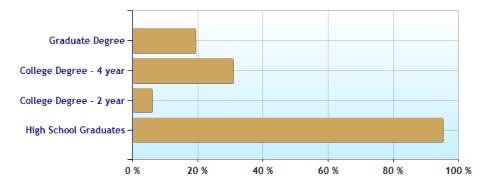
Male/Female Ratio for New Albany



## Education near New Albany, OH

	City	County	State	National
High School Graduates	95.1%	86.9%	83.7%	80.8%
College Degree - 2 year	5.9%	5.7%	6.0%	6.5%
College Degree - 4 year	30.8%	22.2%	14.4%	16.0%
3 Graduate Degree	19.3%	11.0%	7.7%	9.0%
Expenditures per Student	\$5,629	\$6,170	\$5,263	\$5,691
Students per Teacher	18.2	19.1	18.9	15.3
Students per Librarian	278	907	688	803
Students per Guidance Counselor	462	509	583	513

Degree Analysis for New Albany



The data included herein is a compilation of many disparate datasets obtained from various sources and compiled by Real Estate Digital. <u>Complete list of data sources</u>. We use our best efforts to present the most accurate and up-to-date information, but we are not responsible for the results of any defects that may be found to exist, or any lost profits or other consequential damages that may result from such defects. You should not assume that this content is error-free or that it will be suitable for the particular purpose that you have in mind when using it. The owner and operator of the website that displays this data makes no warranty or representation of any kind with respect to the completeness or accuracy of the information included herein.

Community Reports